
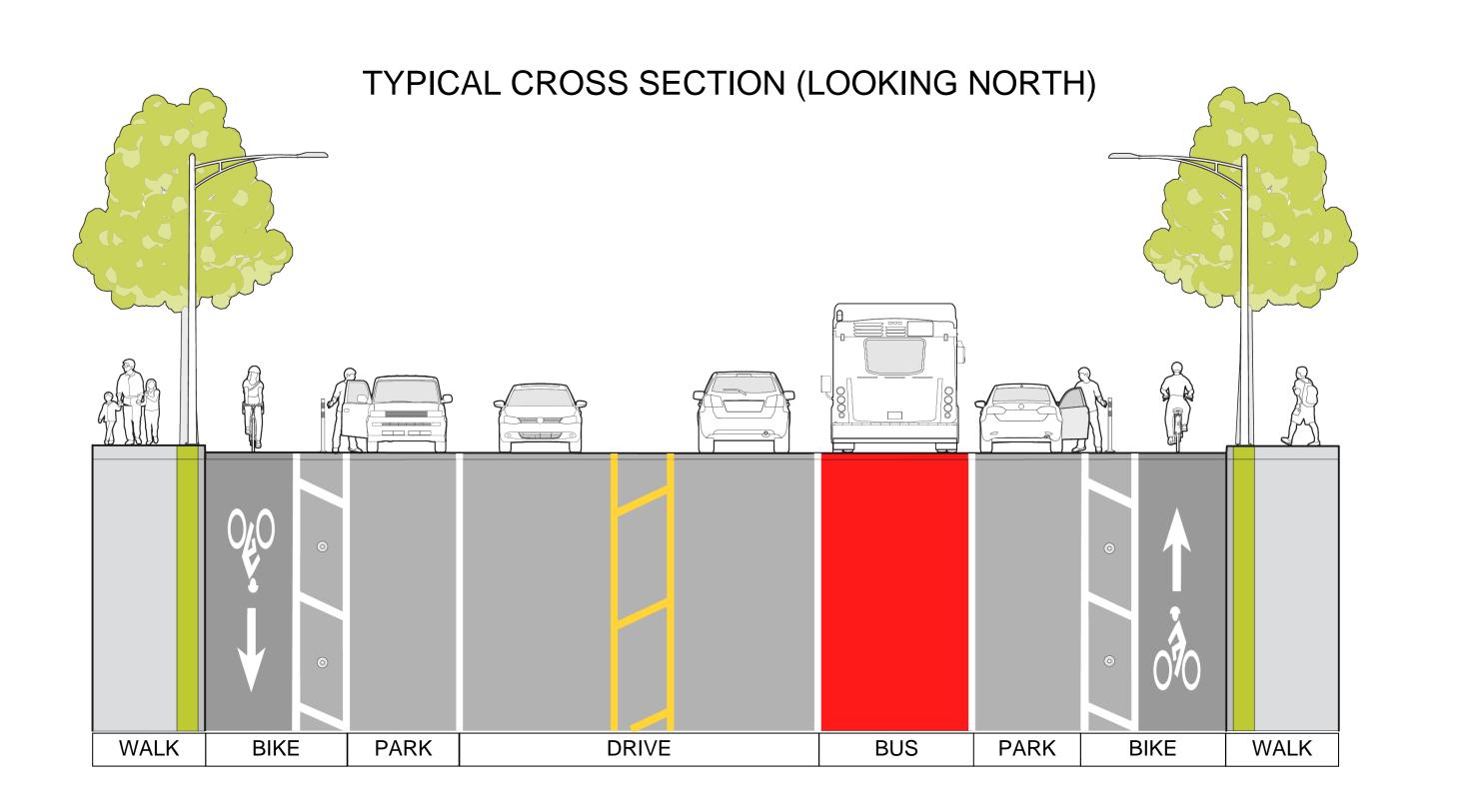
## MASSACHUSETTS AVENUE: LINNAEAN STREET TO WATERHOUSE STREET DRAFT CONCEPT



## LEGEND

- REMOVED OR RELOCATED BUS STOP
- **PROPOSED BUS STOP**
- **T** EXISTING BUS STOP
- SIGNALIZED INTERSECTION
- BICYCLE CONFLICT MARKINGS BUS LANE PAVEMENT MARKINGS
- EXISTING CURB LINE
  - PROPOSED LOADING ZONE
  - PROPOSED ACCESSIBLE PARKING



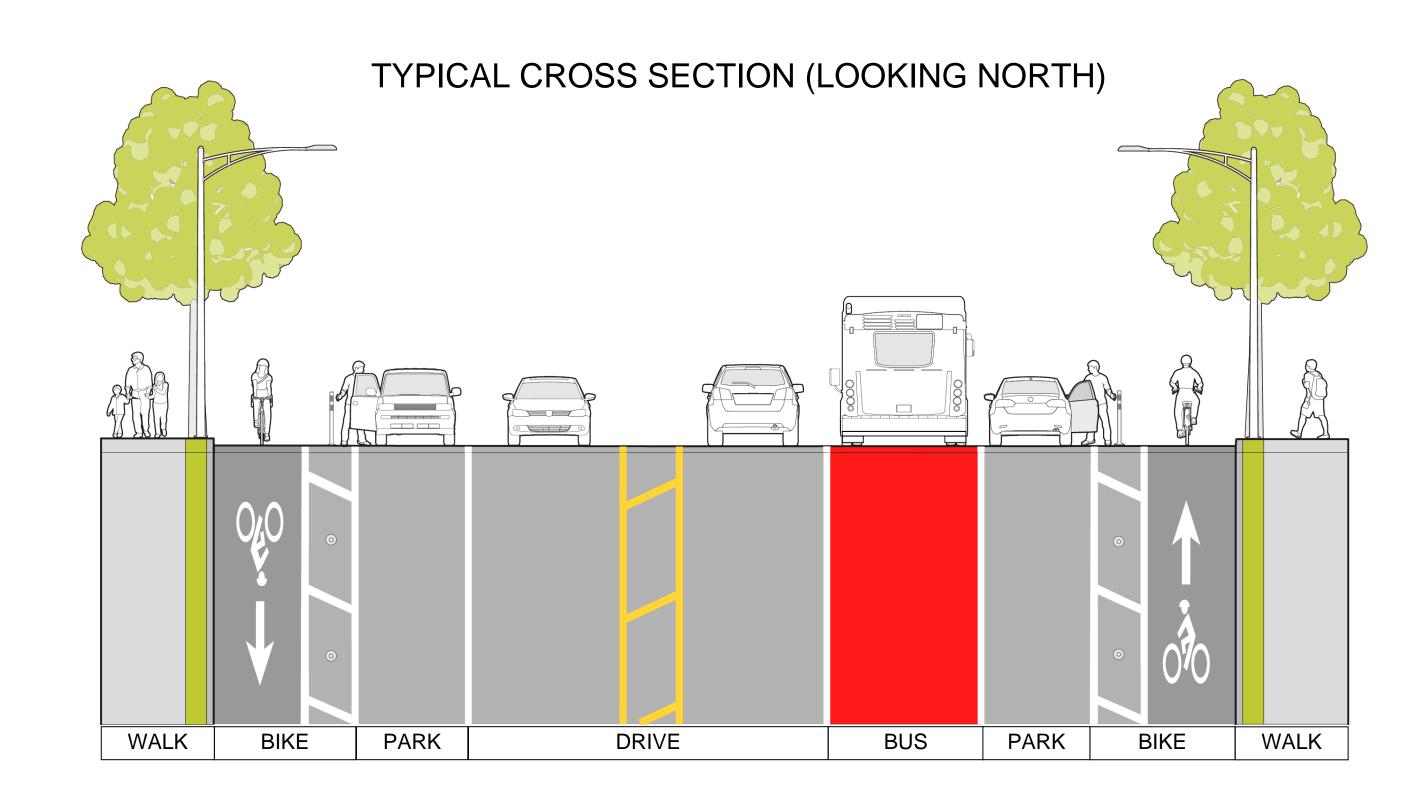
## LEGEND



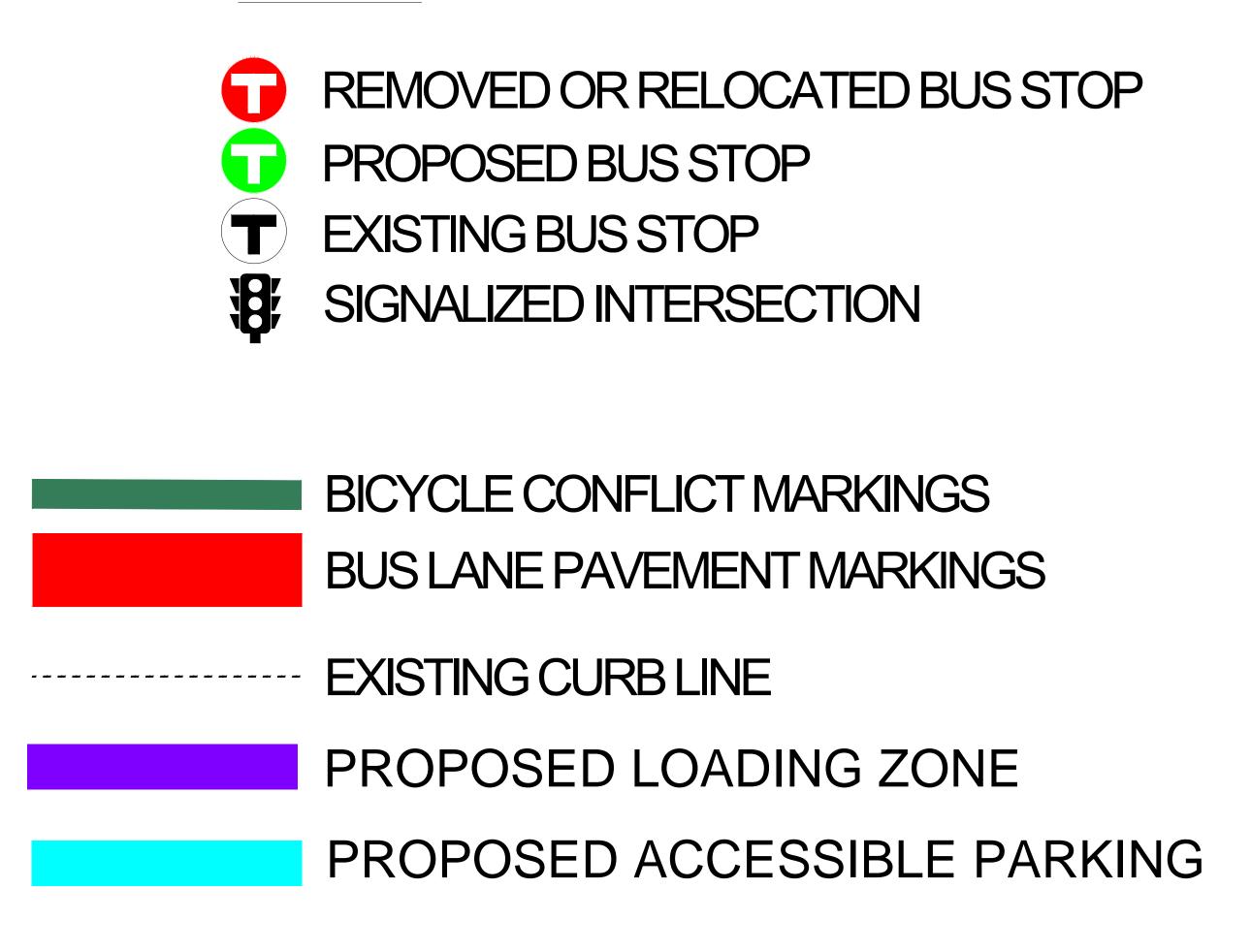
- PROPOSED BUS STOP
- **T** EXISTING BUS STOP
- SIGNALIZED INTERSECTION



- EXISTING CURB LINE
  - PROPOSED LOADING ZONE
  - PROPOSED ACCESSIBLE PARKING



## LEGEND



INSET 2

