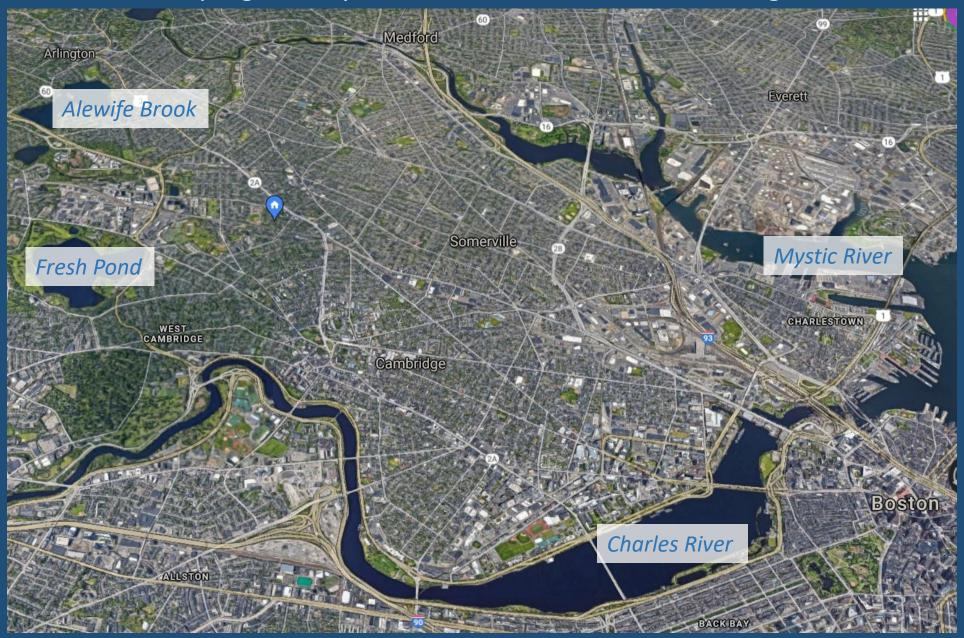
# Geology is Destiny

Surface Geology and the Development of Cambridge

Charles Sullivan
Cambridge Historical Commission
October 7, 2024

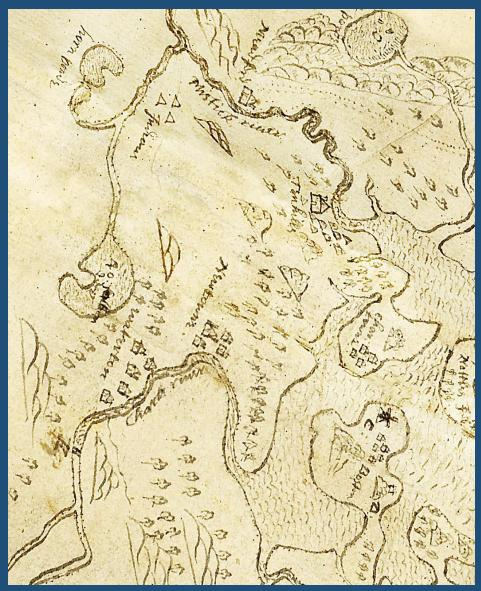
### Keeping History Above Water: The Past as Prologue





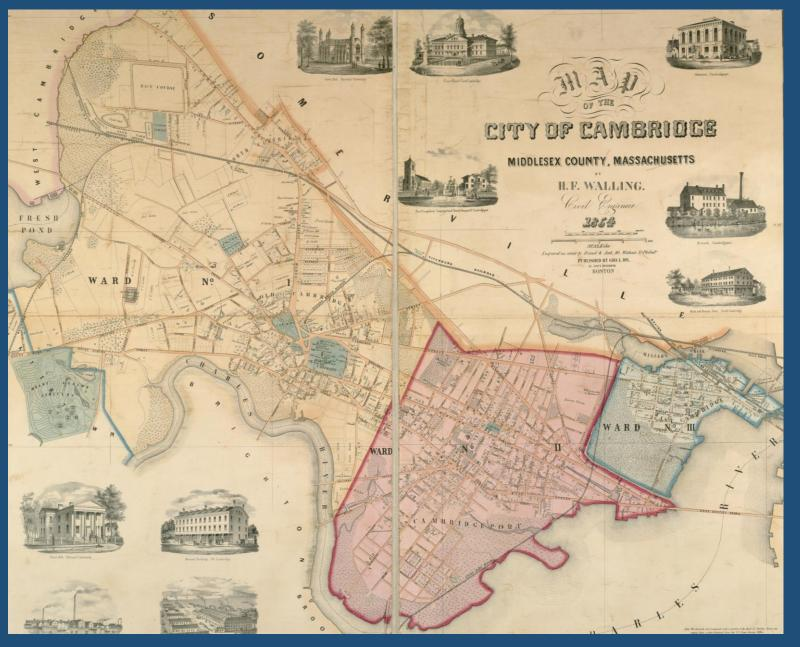
Henry Pelham, A Plan of Boston in New England ... (London, 1777)

### The Watery World of Cambridge, Boston, and Somerville

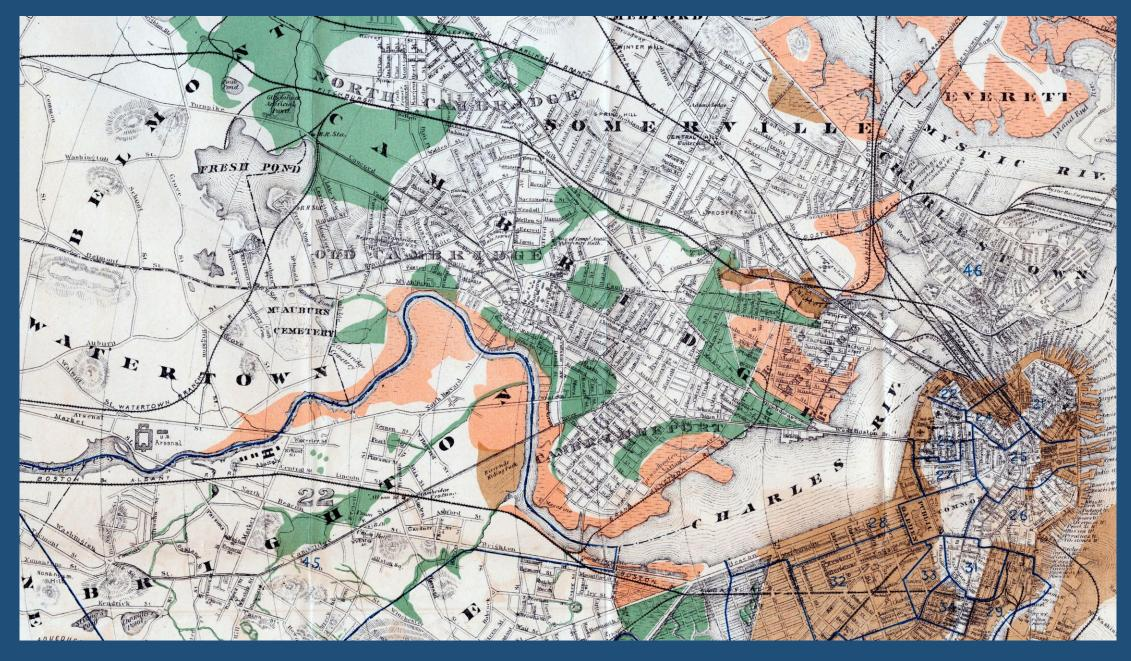




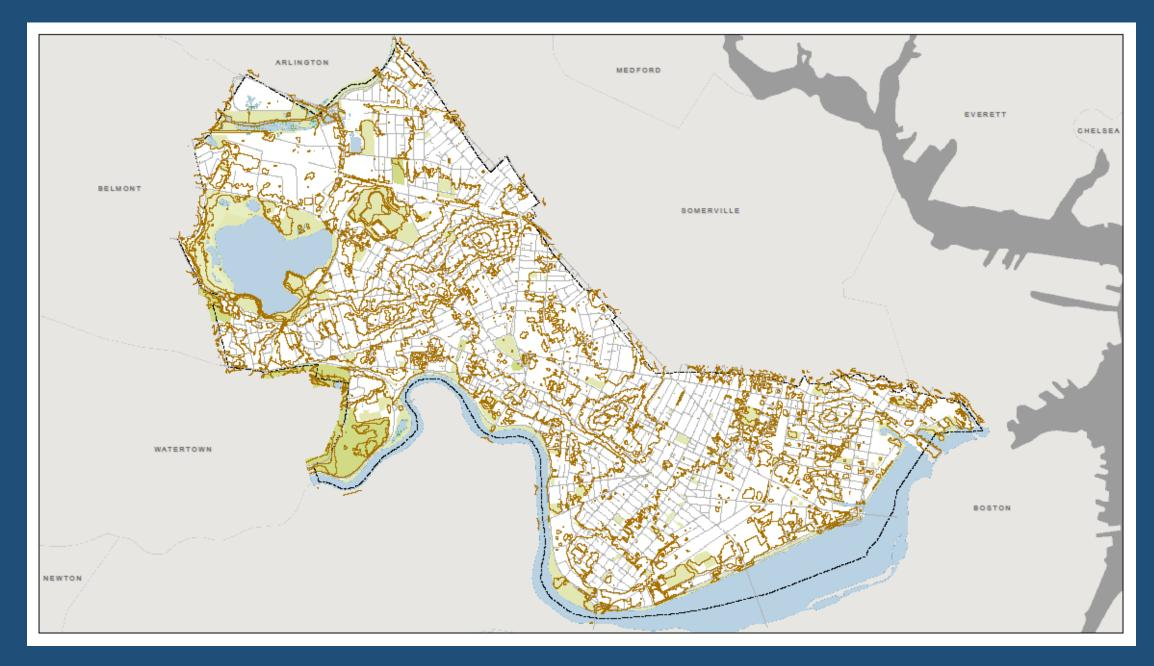
1633 1775



H.F. Walling, Map of the City of Cambridge, Massachusetts (1854)



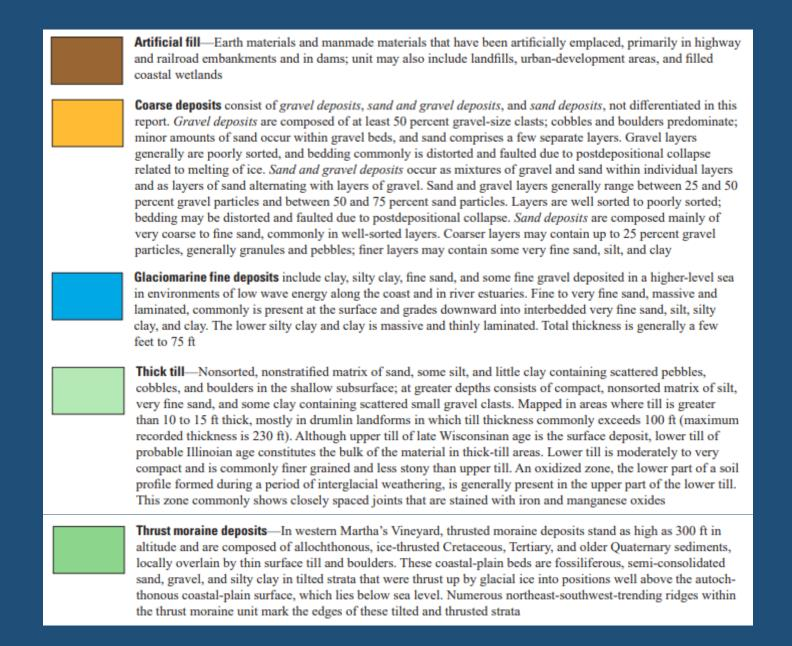
Salt marshes (pink), low-lying land subject to flooding (green) and filled lands (brown), 1877




Current Topography of Cambridge – 10' contour intervals. Cambridge GIS, 2024.




U.S.G.S, Surficial Materials of Massachusetts— A 1:24,000-Scale Geologic Map Database (2018)



# Glaciomarine Fine Deposits



99 Brattle Street, March 27, 2024

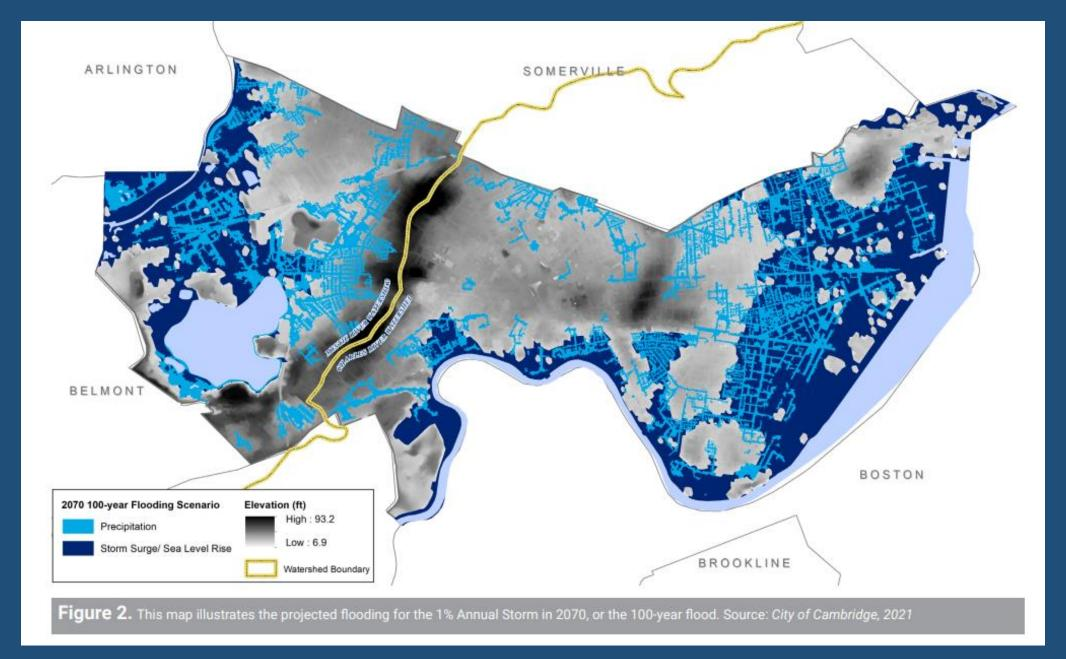


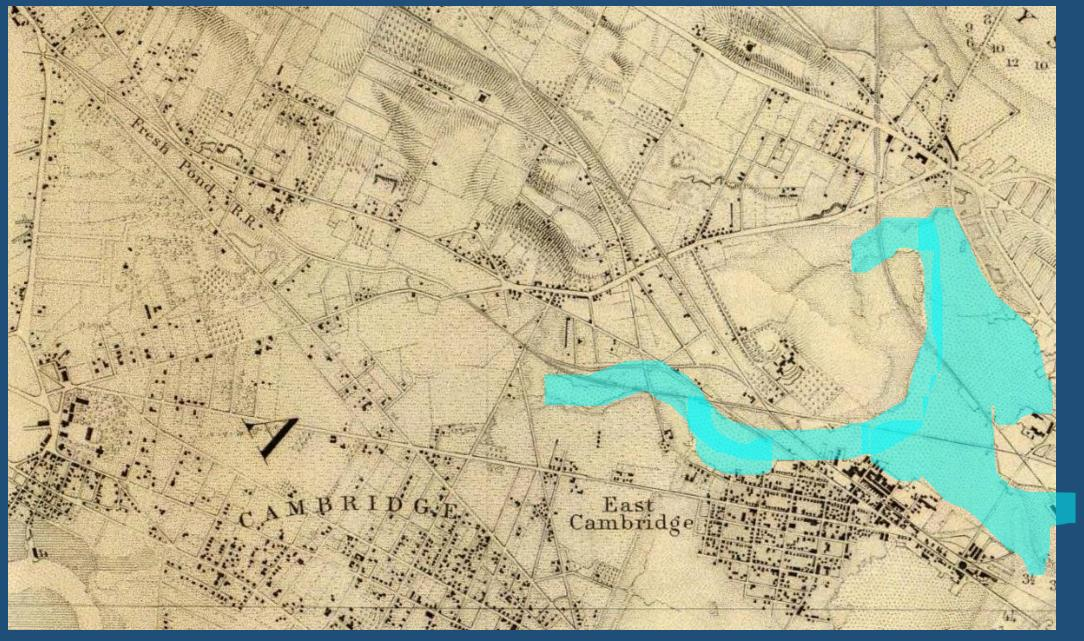
137 Allston Street, July 21, 2022

# Moraine Deposits and Clay

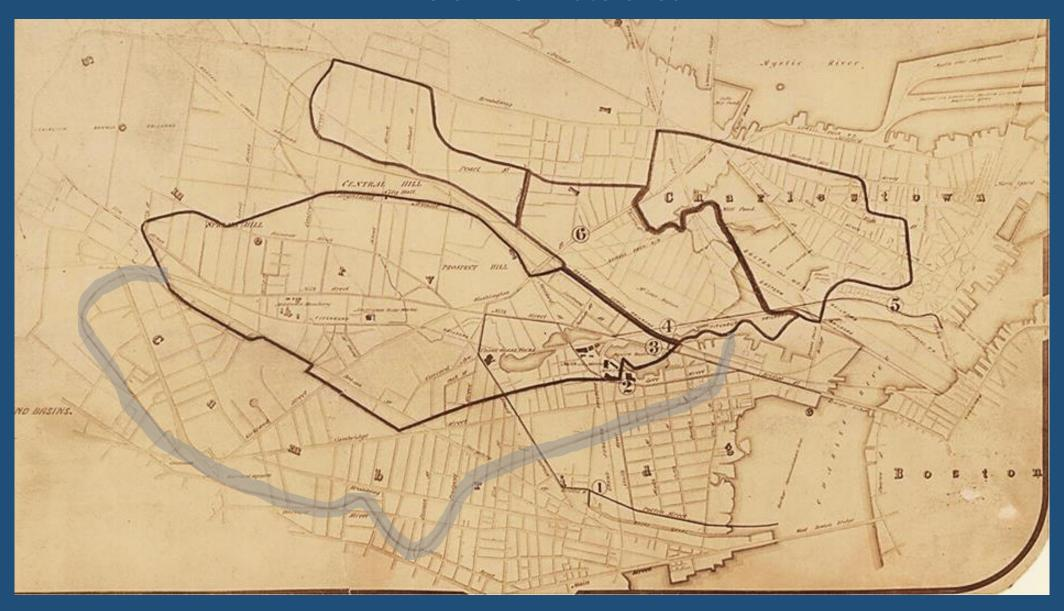


Sherman and Walden Streets, April 29, 2017






U.S. Coast Survey, Boston Harbor (detail). Published in 1857 from surveys made in 1847.



Mass. Board of Harbor Commissioners, Map ... Showing the Draining Area of the Millers River (1872)

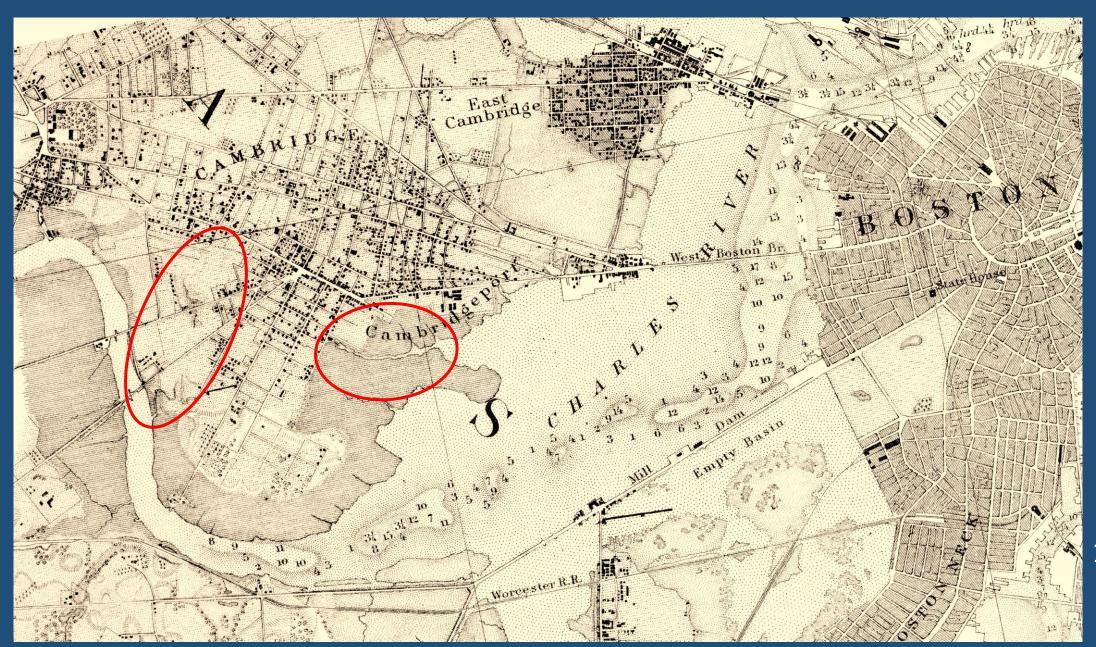


Oxford Street and Divinity Avenue, 1854



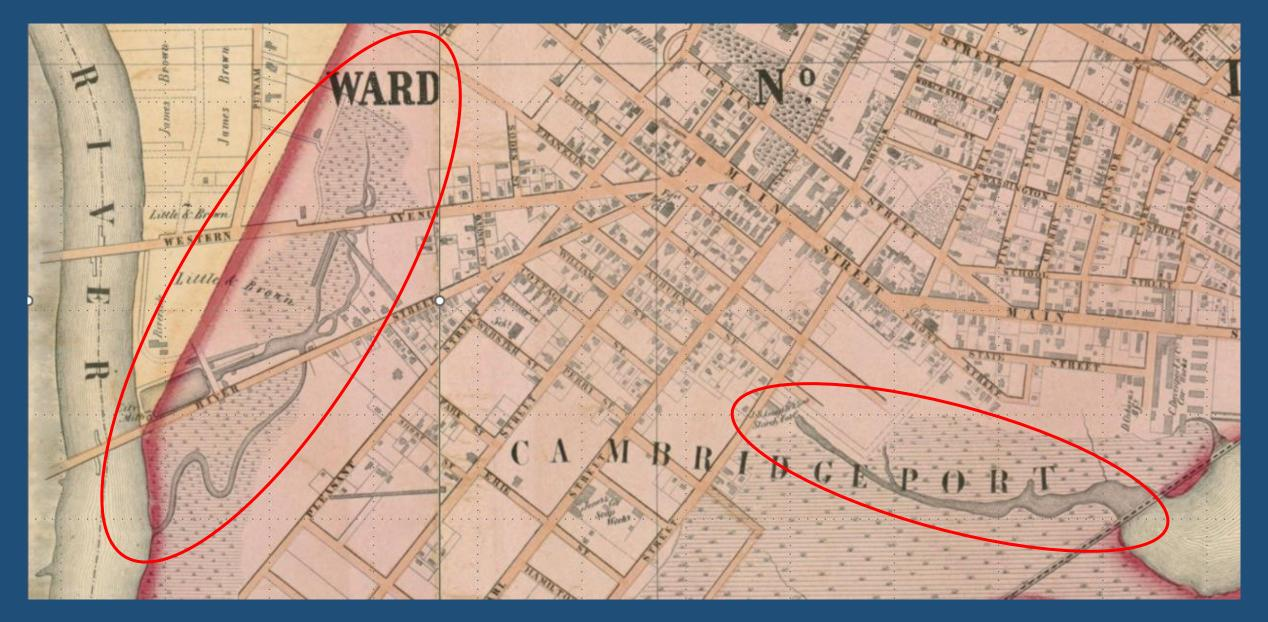
Oxford Street and Divinity Avenue, 1854

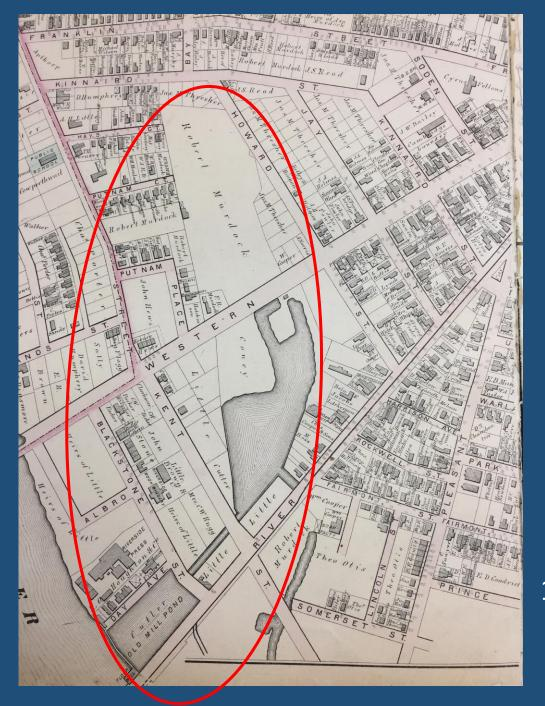
### Cambridgeport

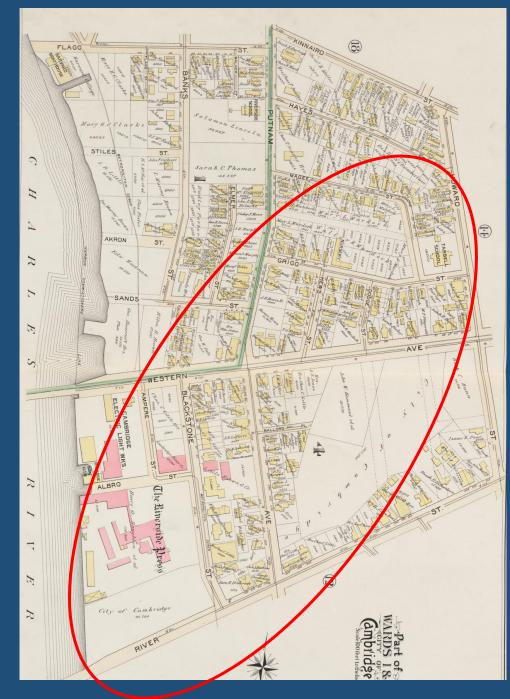


1847

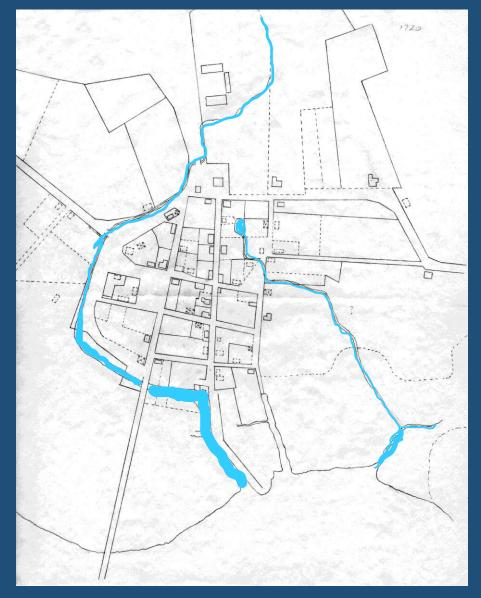
# Cambridgeport

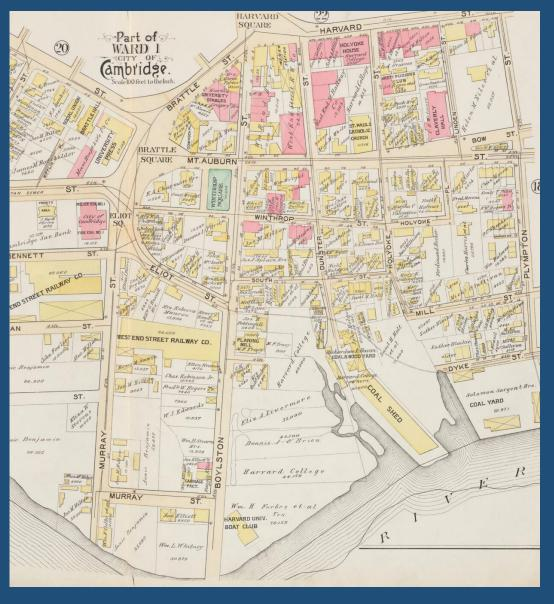






### Town Brook

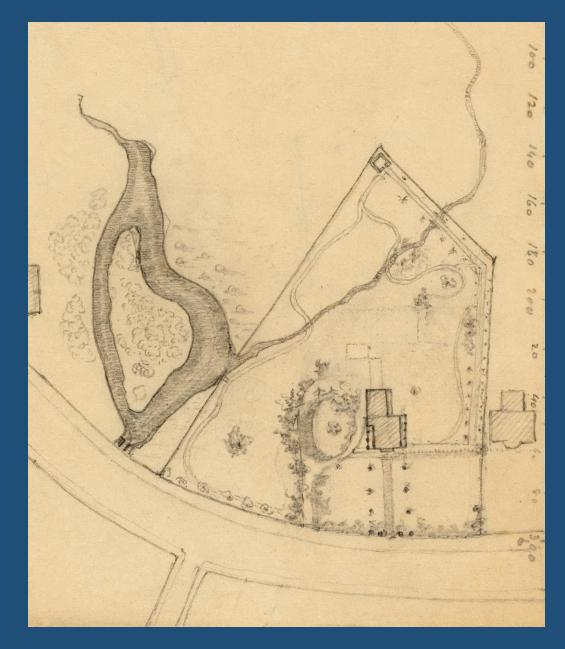




# The Lost Brook



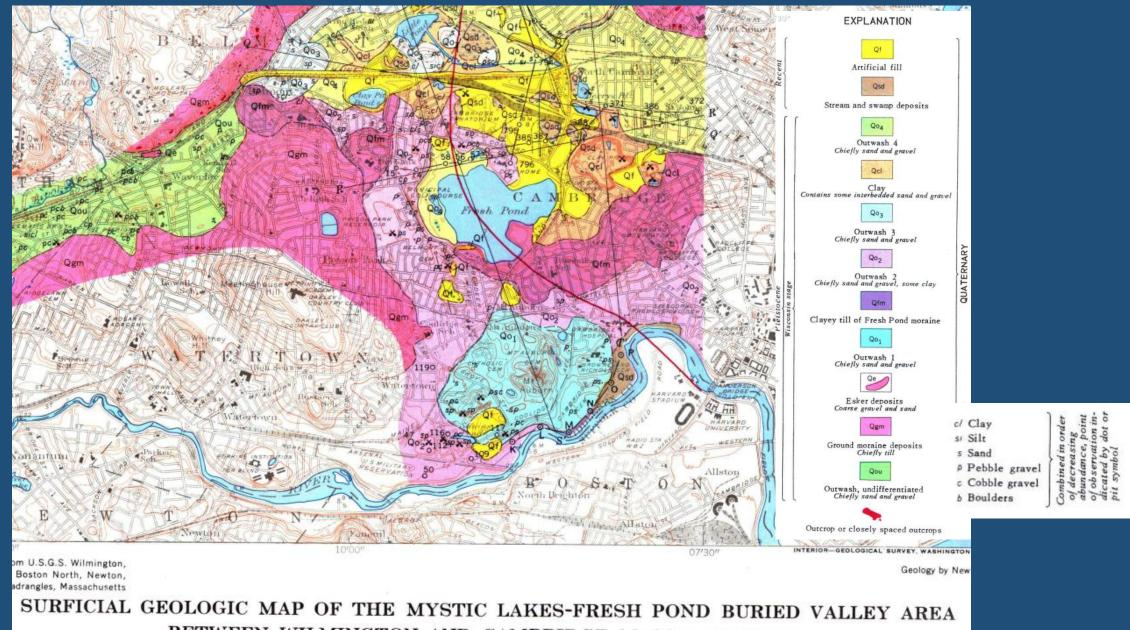
James Hayward, The Streets of Cambridge (1837)



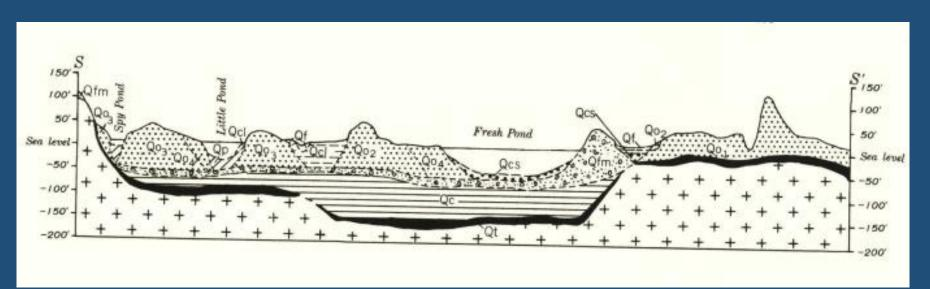


Longfellow house grounds, showing Dictionary Lake, 1844. Sketch by A. W. Longfellow, courtesy National Park Service






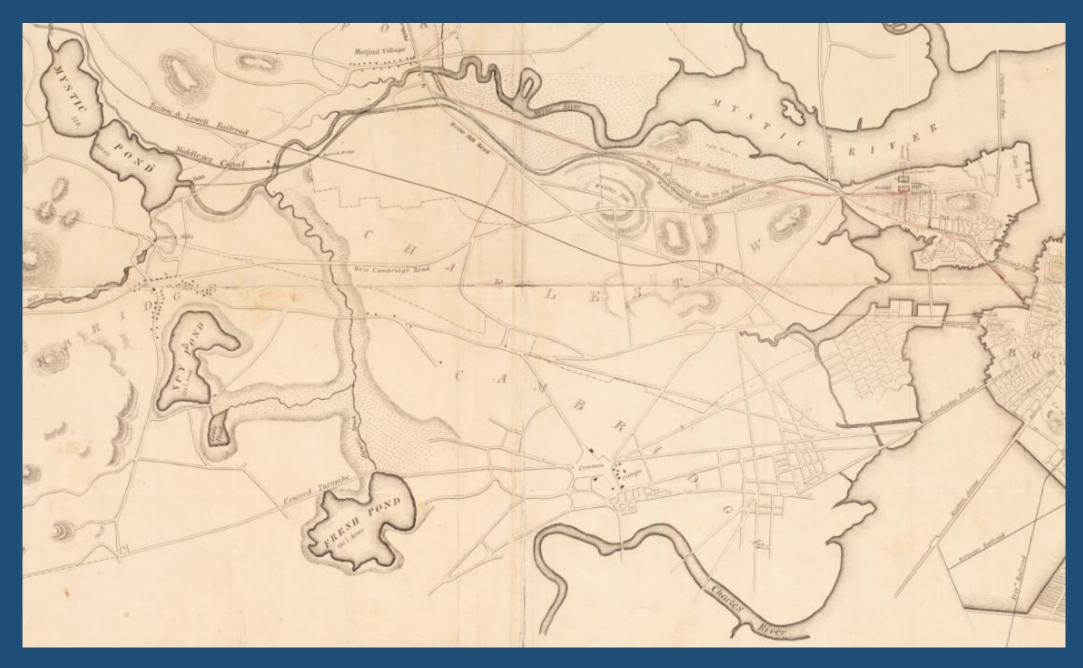
BETWEEN WILMINGTON AND CAMBRIDGE, MASSACHUSETTS



Glacial Geology of the Mystic Lakes-Fresh Pond Area of Massachusetts. Geological Survey Bulletin 1061-F. USGS 1959

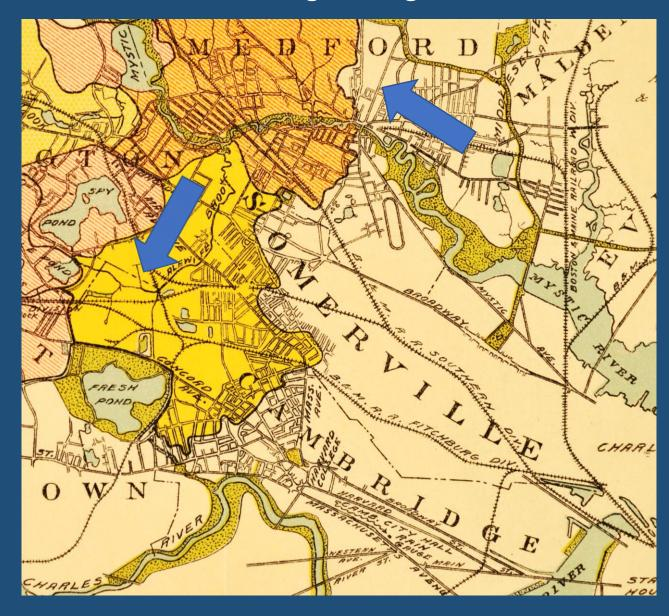


**EXPLANATION** 



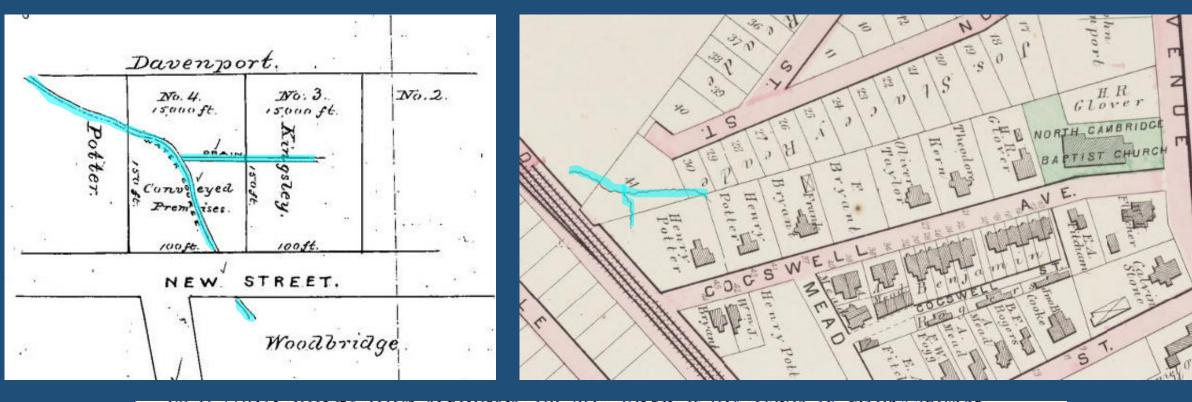
Map of the Water Region of the County of Middlesex ... (1836)

### Potential Flooding Through the Back Door: The Mystic River and Alewife Brook




The Mystic River Watershed, 1904

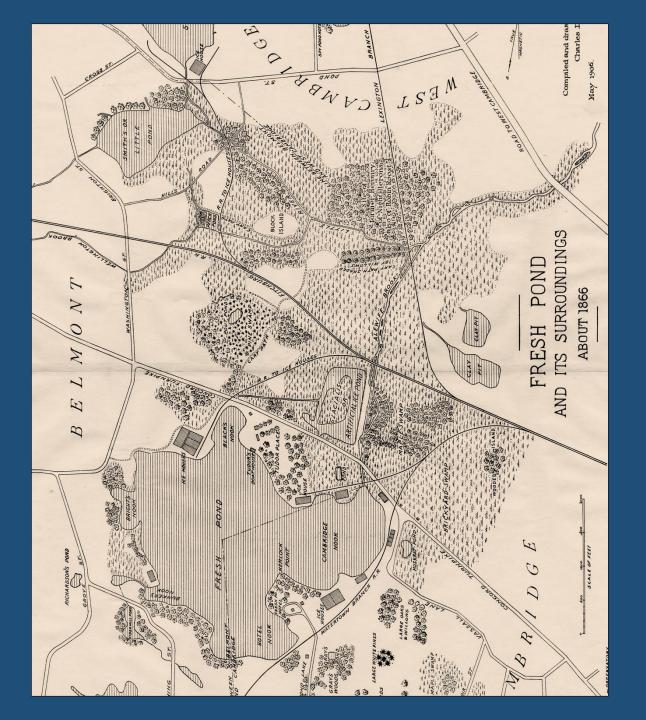




me, and this conveyance is made to some Enoch, subject to any anglesse, of dramage which may expire on account of an ancient water course which much through the premited more improved as a time drain, also to the right of a stone drain from deal che. Three on the Plance ferred to be leading who the water course referred to and now improved as a stone drain, and also subject to the Jollowing reservations, restrict



37 Cogswell Avenue (1854). First floor 6' above sidewalk.



Historic Wetlands in the Alewife Brook Watershed

Source: William Brewster, Birds of the Cambridge Region. Cambridge, 1906



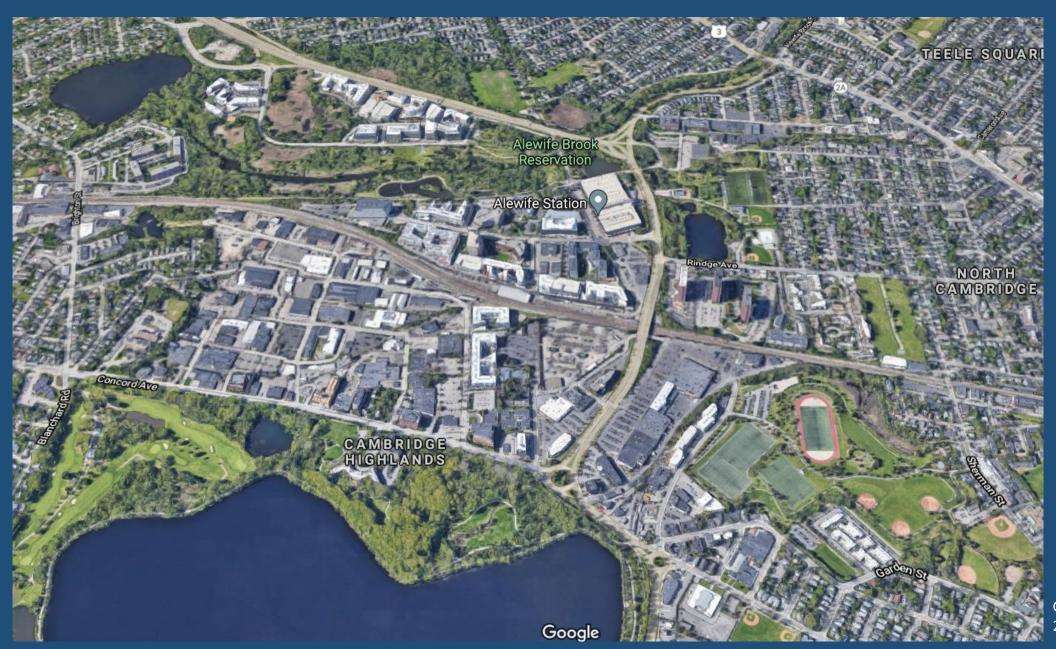
A portion of the Fresh Pond Marshes as they exist to-day. The hills in the distance are in Watertown. Photo by William Lyman Underwood.

#### Fresh Pond Marshes Drained and Filled for Development, 1952



Cambridge Historical Commission

### Alewife Area, 2021



Google Maps, 2021

#### Broadway at Hampshire Street in the Port Neighborhood, July 10, 2010



Cambridge Department of Public Works